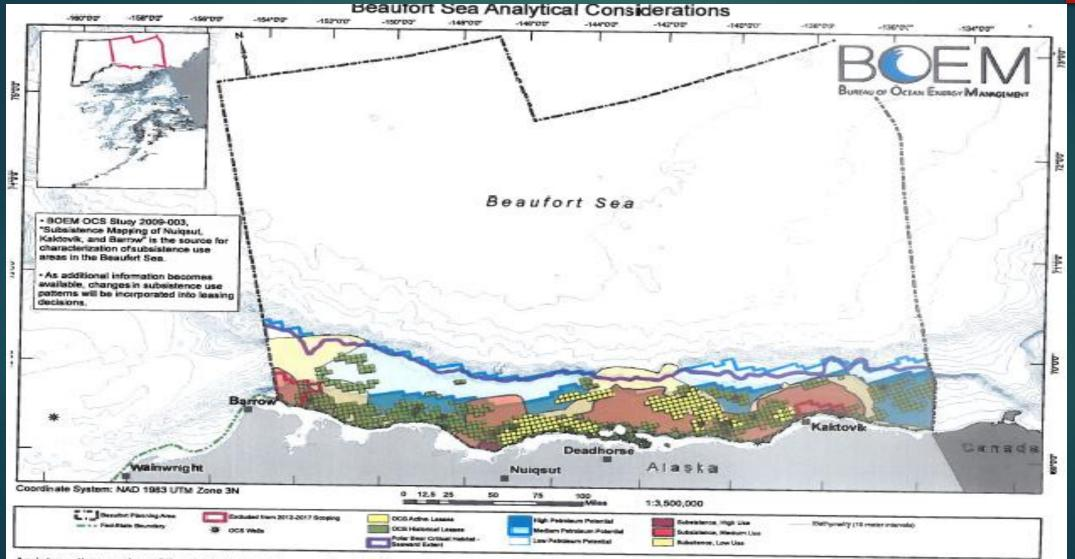
Maps of the Chukchi and Beaufort Areas

PREPARED BY SENATOR JOHN COGHILL'S OFFICE – CHAD HUTCHISON – 2/18/15

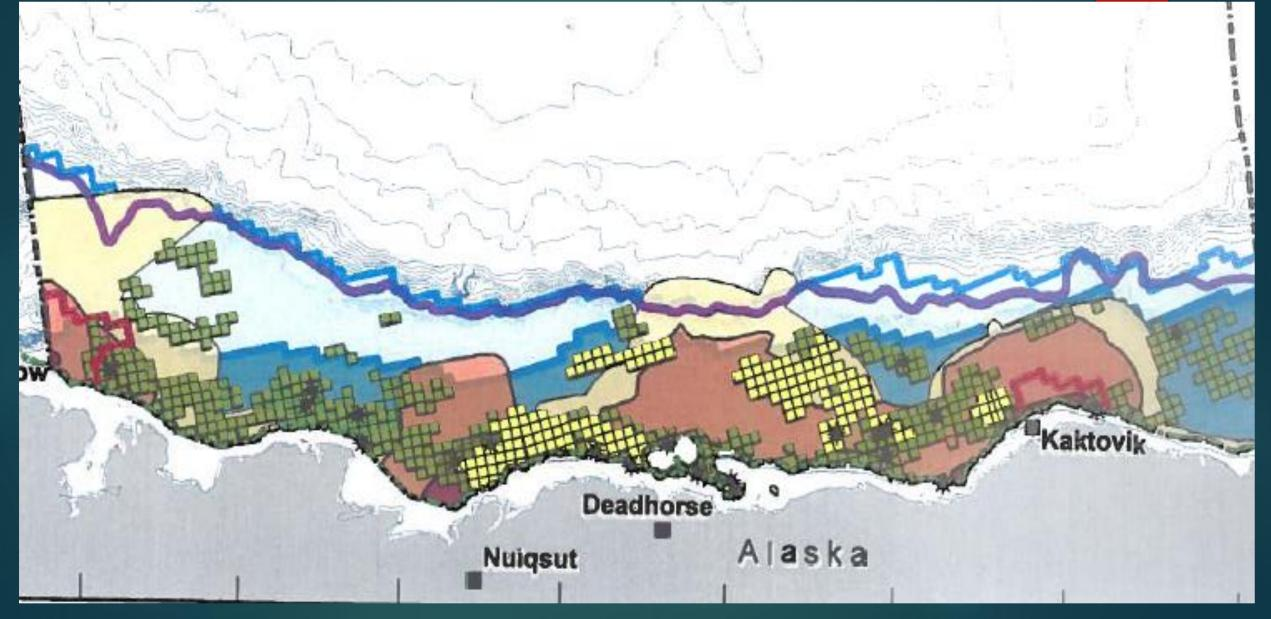
Beaufort Sea



An interactive version of the data depicted here can be found by referencing the "BOEM MMC Mapping Tool - Arctic" map on the Map Gallery Fage on MarineCadastre.gov.

Or on direct to: http://www.marinecadastre.gov/MMC%20Panes/nallery.asnx

Beaufort Sea...Continued



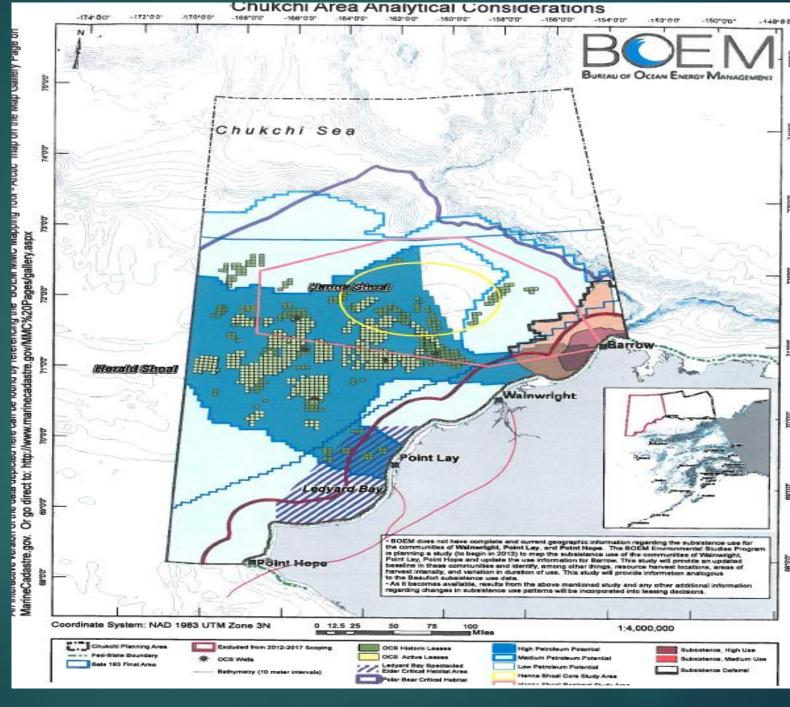
Beaufort Sea...Continued

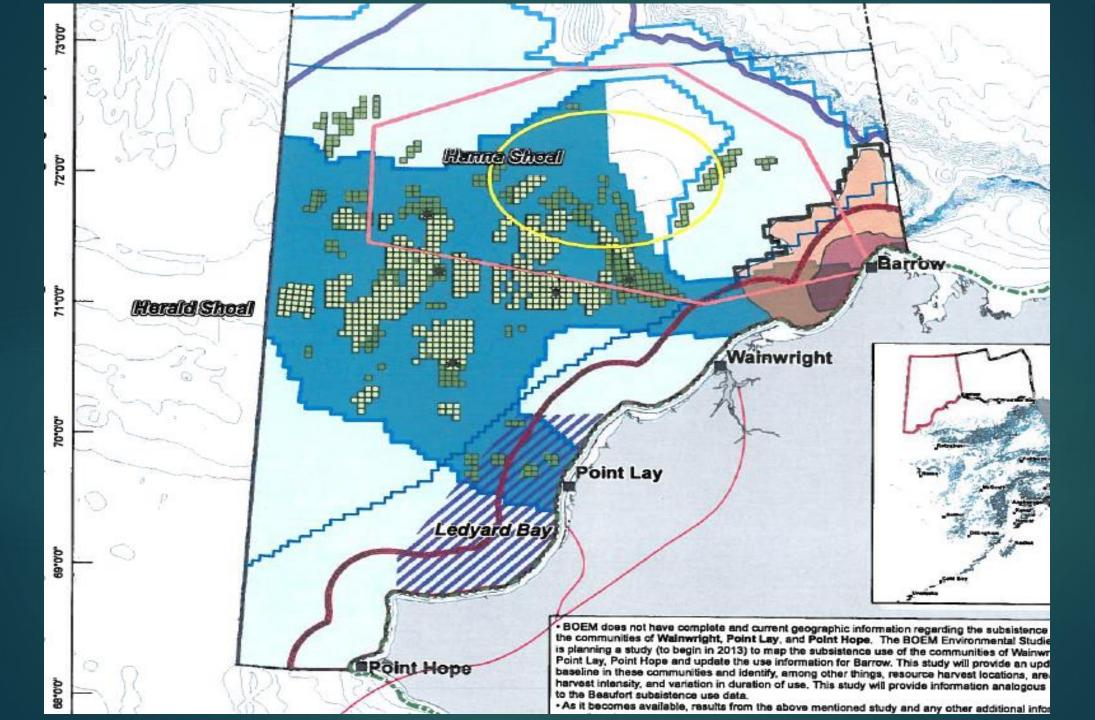


Beaufort Sea...Continued



Chukchi





Chukchi Sea...Continued

