# ALASKA STATE SENATE

Interim:

1292 Sadler Way, Ste. 340 Fairbanks, Alaska 99701 Phone: (907) 451-2157

Fax: (907) 452-3401



Session: State Capitol, Room 119 Juneau, Alaska 99801-1182 Phone: (907) 465-3719

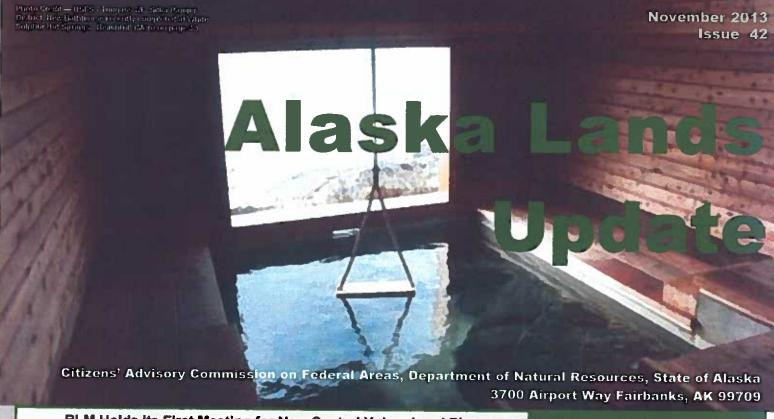
Fax: (907) 465-3258

# SENATOR JOHN COGHILL

## **BACK-UP INFORMATION**

# Please see the following:

- 1. Alaska Lands Update, November 2013;
- 2. Alaska Lands Update, December 2013.



#### BLM Holds its First Meeting for New Central Yukon Land Plan and Extends Comment Period Deadline

The Bureau of Land Management announced the start website at www.blm.gov/ek as this information becomes of its public meeting series for the scoping period for the available. Central Yukon Resource Management Plan / Environmenbanks on Monday, Oct. 28 and will continue as follows:

Community	Date/Time/Location
Koyukuk	Tues. Oct. 29, 1:30 p.m., Community Center
Wiseman	Thurs, Oct. 31, 2 p.m., Community Center
Nenana	Mon. Nov. 4, TBD
Nulato	Tues. Nov. 5, TBD
Stevens Village	Wed. Nov. 6, TBD
Ruby	Thurs. Nov. 7* (tentative)
Lake Minchumina	Mon. Nov. 18, 2 p.m., Library
Anchorage	Week of Dec. 2, Campbell tract Science Center

Meetings in another six communities, as well as specific site at: www.blm.gov/ak/planning. meeting places and times, will be posted on the BLM's

#### Rural Determination Process **Rulemaking Comment Period Extended**

Collectively, the US Forest Service and the US Fish and Wildlife Service have amounced in the Federal Register an extension of the comment period for a proposed rulemaking on the rural determination process. The Federal Subsistence Board is extending the comment period through December 2. 2013, on its earlier request for comments. The Federal Subsistence Regional Advisory Councils, through the Board, has rescheduled public meetings to receive comments and make recommendations to the Federal Subsistence Board

> Comments may be submitted electronically to eistenceid fes, gov

To review the announcement in the Federal Register visit: Search Docket ID: FS FRDOC 0001 1693

During the scoping period for this plan, the BLM is seektal Impact Statement. The first meeting was held at the ing input from the public and interested agencies on the Morris Thompson Cultural and Visitors Center in Fair- nature and extent of issues and impacts to be addressed in the RMP, which will provide future direction for approximately 16 million acres of BLM-administered public land in central and northern Alaska. This includes the Dalton Highway Corridor, BLM-managed lands in the central Yukon River watershed, and the Central Arctic Management Area Wilderness Study Area. Development of the plan will take several years.

There is also a new date for the close of the scoping period for this plan. The BLM initially scheduled 180 days for scoping, and the original date for the close of the scoping period was December 11, 2013. Due to the lapse in appropriations and the resulting Federal government shutdown, the documents were not available on the BLM website from October 1 through October 16, 2013, Accordingly, the new date for the close of the scoping period for the Central Yukon RMP/EIS is January 17, 2014.

Public involvement is an essential and required part of the planning process, and comments submitted by January 17, 2014 will be included in the BLM's scoping report for the RMP.

For more information on the plan, the process and how to provide comment, visit the BLM planning web-

New Date for the Close of Scoping Comments for the Bering Sea-Western interior Plan as a result of the Federal Government Shutdown

The Bureau of Land Management announced on October 25 the new date for the close of the public scoping comment period for the Bering Sea Western Interior Resource Management Plan (BSWI RMP). The BLM Initially scheduled for the close of the public scoping comments to be December 16, 2013, but due to the lapse in appropriations and the resulting Federal government shutdown, the documents were not available to the public on the BLM website during that time. Therefore, the deadline has been extended to January 17, 2014.

Public involvement is an essential and required part of the planning process, and comments submitted by January 17, 2014 will be included in the Scoping Report.

Comments may be submitted to BSWI\_RMP\_Comment@blm.gov. For more information, visit our website at www.blm.gov/ak/olanning.

# IN THIS ISSUE:

BLM-AK announces Public Meeting Schedule and Scoping Comment Parlod Deadline Extension in the Central Yukon -

**New Date for the Close of Scoping Comments** for the Bering Sea Western Interior Plan -

Reminders -

**BLM fulfills final ANCSA Entitlement** for Oceanside Corporation -

**BLM-AK Travel and Transportation** Planning and Process Meeting -

> State of Alaska Requests U.S. Supreme Court Review of Federal Reserved Water Rights Case -

The Changing Face of Visitation on the Tongass National Forest: Cabin Program -

White Sulphur Hot Springs Bathhouse COMPLETE! -

USFS Considers Closure of Twelve Public-Use Cabins: Some Volunteers are Frustrated by the Regulations -

U.S. Fish and Wildlife Service Issues Emergency Closu Brown Bear Sport Hunting on Kenai NWR -

State Disappointed with U.S.FWS Decision to Close Brown Bear Hunting on the Kenal Peninsula -

State Does Good, Sustainable Work in Managing Kenal Brown Bears (ADN - Compass; 11/1/13) -

> USFS Considers Cabin Closures ... (continued from page 3) -

State Does Good\_(continued from page 4)

Hawadax Island recovery exceeding expectations - the Rat Island makeover more than just a name change -

Science Center Back in Business -

Page. 1

# Deadlines and Reminders

- BLM-Bering Sea Western Interior Resource Management Plan has opened public scoping though January 17, 2014. More information and to submit comments visit the project website at: http://www.blm.gov/ak/st/en/prog/planning/bering\_sea\_western.html;
- Central Yukon Planning Area Scoping Comment Period through January 17, 2014. For information at: www.blm.gov/ak or email the project Manager at i05cole@blm.gov;
- The Chugach National Forest Plan Revision Phase I Assessment is well underway. Planning Meetings have been rescheduled for these communities: Girdwood & Whittier combo meeting: Wednesday November 13, 6:00-9:00 pm at the Girdwood Community Center; Anchorage: Wednesday, November 20, 6:00-9:00 pm at the Chugach National Forest 161 E. 1st Avenue, Door 8. For more information visit the planning website at: http://www.fs.usda.gov/detail/chugach/ landmanagement/planning/?cid=stelprdb5408185;
- The USFS proposes to issue a permanent Ecological Restoration Policy in Forest Service Manual (FSM) 2020 and is accepting comments until November 12, 2013. For more information visit the project website at: http://www.fs.fed.us/restoration;
- ANILCA TRAININGS conducted by the Institute of the North—a twice annual training "...at the request of Congress, the Institute of the North created a detailed and in-depth training curriculum on the Alaska National Interest Lands Conservation Act (ANILCA) of 1980. The curriculum illuminates the Alaska context for this sweeping and historic lands act and explains, in detail, its unique aspects." This is a two-day course, in Anchorage, on March 5-6, 2014. For more information, visit the Institute of the North online at: https://www.institutenorth.org/programs/alaska-commons/anilcatraining/;
- "In Hovercraft case, Judge Rules Park Rules Apply Across Nation -- Including Alaska": Alaska Dispatch, November 3, 2013; online post at: http://www.alaskadispatch.com/article/20131103/ hovercraft-case-judge-rules-park-rules-apply-across-pation-including-alaska;
- State of Alaska—DNR's new Land Records Site: http://dnr.alaska.gov/landrecords/.

# Agency Websites:

National Park Service http://www.nps.gov/state/ak/index.htm

U.S. Fish & Wildlife Service http://alaska.fws.gov/

U.S. Forest Service - Region 10, AK http://www.fs.usda.gov/r10/

**Bureau of Land Management** http://www.blm.gov/ak/st/en.html

Department of the Interior http://www.doi.gov/

National Marine Fisheries Service http://www.nmfs.noaa.gov/

## BLM-Alaska Travel and Transportation Planning To hold Agency Meeting to Discuss BLM's Process

BLM-Alaska invites the public and access to across its lands, agencies to attend a discussion opportunity focusing on the BLM Travel of BLM Travel Management Planning, and Transportation Planning process focusing on: and access to and across BLMmanaged lands.

This meeting will be at the BLM Anchorage District Office located at Campbell Tract off Elmore Road on November 21, 2013 1-4pm. This discussion is open to the public but seating is limited. You should consider attending if you are interested in learning about how BLM plans for

#### BLM fulfills final ANCSA entitlement for Oceanside Corporation

The Bureau of Land Management announced on October 28 that it had made an important land transfer to Oceanside Corporation, completing the corporation's land entitlement under the Alaska Native Claims Settlement Act of 1971 (ANCSA). Oceanside Corporation was formed under ANCSA to represent the Alaska Native village of Per-

The signing ceremony was held in Anchorage. Oceanside's corporate board was present, as well as attorney Sam Fortier and Francisca Demoski from Bristol Bay regional corporation. BLM-Alaska State Director Bud C. Cribley signed the final patent for 6,880 acres

Oceanside Corporation received its first conveyances under ANCSA from BLM in February, 1978. With this patent, Oceanside Corporation received just over 93,926 acres of land in the vicinity of Perryville on the Alaska Peninsula.

The discussion will cover the basics

- · An overview of the BLM Travel and Transportation Management policy;
- The BLM Travel and Transportation Planning process;
- · The distinction between land use planning and implementation level decisions:
- · The scope of public, local, and administrative use that is evaluated during the Travel Management Planning Process, and:
- · The discussion will not cover specific or individual property issues but Staff will be on hand after the discussion:

For more information, please contact Mr. Randy Goodwin, Alaska Travel Management & OHV Coordinator at: (907) 474-2369 or by email: rgoodwin@blm.gov.

**RECENT CACFA meetings have** been streamed LIVE, in real time, on Alaska Legislative Television: www.aki.tv. Thank you very much to the State of Alaska Staff that make this available and to '360North' and 'GaveJALASKA' who manage the archive for CACFA at:

http://www.360north.org/gavejarchives/? catego

ry gearch=Citizens+Advisory+Commissi ontontFederaltAreas. Thank youl

## State of Alaska Requests U.S. Supreme Court Review of **Federal Reserved Water Rights Case**

On November 4, 2013, the State of Alaska filed a petition for writ of certiorari with the United States Supreme Court in State v. Jewell. The petition requests review of the Ninth Circuit Court of Appeals' decision extending control over fishing and hunting to the federal government on state-owned navigable waters not only in, but also adjacent to federal

The case involves fundamental questions of control and authority over navigable waters in the state. When Alaska became a state, it was granted the same sovereign rights as all other states, including title to the lands underlying navigable waterways within its borders, and the right to control those navigable waters and the resources in them. This right applies regardless of whether the waterway goes through federal land.

According to Attorney General Michael Geraghty, "This decision not only threatens the principle that Alaskans should manage their own fish and game, which was the impetus for Alaska statehood, but also the ability of the State to conserve its resources for future generations."

A federal regulation promulgated in 1999 took away control of navigable waters from the State and placed them under the authority of the federal government. Relying on an unprecedented extension of the federal reserved water rights doctrine, the Ninth Circuit upheld the regulation extending federal subsistence jurisdiction to navigable waterways not only in, but adjacent to federal lands under the Alaska National Interest Lands Conservation Act (ANILCA). This has led to conflicts and confusion about whether federal or state laws relating to fishing, hunting, and resource conservation apply on state-owned navigable waterways.

"Confusion and uncertainty for user groups do not serve Alaskans. That confusion, and the potential for future conflicts and litigation, will only increase," stated Attorney General Geraghty, in explaining why the State is seeking appellate review. To review the State's petition visit: http:// gov.alaska.gov/parnell\_media/resources\_files/petition110413.pdf. +

#### Commission Members

Representative Wes Keller, Wasilia Chairman - (H)

Mark Fish, Anchorage

Vice Chairman - (G)

Rod Arno, Palmer (S)

**Executive Committee** 

Charlie Lean, Nome (G)

**Executive Committee** 

Senator John Coghill, Fairbanks (G)

Teresa Hanson, Fairbanks (G)

Kathleen Liska, Anchorage (G)

Mike Meekin, Palmer (H)

Warren Oison, Anchorage (S)

Ron Somerville, Juneau (H)

Susan Smith, Chokosna (G)

Frank Woods, Dillingham (G)

(S) SENATE APPOINTMENT

(H) HOUSE APPOINTMENT

#### Commission Staff

Stan Leaphart **Executive Director** 

907-374-3737

stan.leaphart@alaska.gov

Karrie Improte

Commission Assistant

907-451-2035

karrie.improte@alaska.gov

For more information, visit our website:

#### www.dnr.alaska.gov/commis/cacfa

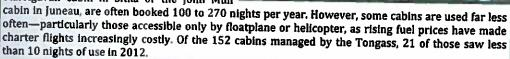
AS 41.37.160 The Citizens' Advisory Commission on Federal Management Areas in Alaska is established in the department [Natural Resources]. In the exercise of its responsibilities, the commission shall consider the views of citizens of the state and officials of the state.

## The Changing Face of Visitation on the Tongass National Forest: Cabin Program

The changing face of visitation on the Tongass National Forest, along with the reality of shrinking budgets, has prompted Tongass managers to begin strategically planning for the future of the forest's 152 recreation cabins. Increasing costs and declining funding resulted in a \$600,000 budget shortfall in the forest's cabin program this year. In the strategic plan, managers aim to identify cabins that are underused, dilapidated, or otherwise unsustainable, and explore how the forest can refocus available funding on those cabins which are most heavily used and valued by the public. Another goal is to build partnerships with Tongass cabin users to sustain more cabins through volunteer work projects and philanthropy.

"Cabins on the Tongass are some of the forest's most unique and popular visitor destinations, and they are a valued part of our recreation offerings," says Forest Supervisor Forrest Cole. "Public recreation cabins on the Tongass are important to all of us in Southeast Alaska, because we use them for family recreation, hunting, fishing, and sometimes for emergency shelter. Unfortunately, we are faced with the challenge of sustaining a program we cannot afford."

The forest's most popular cabins—generally those on or near the road system, such as the Starrigavan cabin in Sitka or the John Muir





...due to sequestration and other reductions, federal funding received by the Tongass for recreation facilities has dropped nearly 50%, from a late-2000s average of \$2.1 million per year to just \$1.1 million this past year. Further reductions are projected in 2014 and beyond, therefore the forest is planning to adjust to these financial constraints while supporting as many facilities as feasi-Declining funding has already constrained the forest's ability to keep up with deferred cabin maintenance, meaning that little-used cabins have been allowed to deteriorate. Many cabins are already considered to

be in "poor" or "very poor" condition and need significant rehabilitation or even reconstruction to remain safe for use. Rather than exposing the public to unsafe facility conditions, the plan is intended to develop a smaller, sustainable cabin program.

More details will be provided as they become available. For more information, contact Hans von Rekowski, Recreation, Heritage, and Wilderness Staff Officer at 907-747-4217 or e-mail at hvonrekowski@fs.fed.us. For more information on Tongass National Forest cabins. go www.fs.usda.gov/goto/R10/Toneass/ Cabins. To rent a cabin, go to http:// www.recreation.gov.

The White Sulphur Springs Bathhouse is Complete The staff on the Tongass is very proud to announce that the bathhouse at White Sulphur Hot Springs has been completed and is

absolutely beautiful. The site is open for business (see pictures above.) We agree, the building is spectacular and worthy of a visit. Thank you!

# Forest Service Considers Closure of Twelve Public-Use Cabins - Some Volunteers Frustrated by Regulations

Faced with a shrinking budget and low usage numbers in remote locations, the Forest Service is evaluating the removal of 12 of its 152 cabins in summer 2014, converting three of the 12 into three-sided shelters. Even after the cabins' removal, however, the organization will continue to face challenges related to funding. Meanwhile, rule changes involving chainsaws have driven away the Territorial Sportsmen, a Juneau-based organization which built and maintained cabins on Admiralty Island for more than 50 years for free.

Michelle Putz, Team Leader for the Tongass National Forest Sustainable Cabin Management Project, said the Forest Service plans to release an environmental assessment (EA) within the next month evaluating the 12 cabins along three alternatives: first, doing nothing; second, the "proposed action," on which the service received comments in fall of 2012; and third, an alternative based on those comments and internal discussion.

The cabins slated for removal under the "proposed

action" are Beaver Camp, Binkley Slough, Checats Lake, De Boer Lake, Maksoutof Lake, McGilvery, Red Alders, Rezanof Lake and Square Lake. They're near Ketchikan, Petersburg, Sitka, Thorne Bay, Wrangell and Yakutat. Those slated for conversion to a threesided shelter are Big Goat (Ketchikan), Distin Lake (Admiralty) and Harvey Lake (Petersburg).

Each cabin slated for removal has different circumstances, she said. (For a full description of the cabins involved and the circumstances behind removal visit:

(continue on page 5.)

#### U.S. Fish and Wildlife Service Issues Emergency Closure of Brown Bear Sport Hunting on Kenai National Wildlife Refuge

The Service announced on October 25 there would be an emergency closure of sport hunting of brown bears on the Kenai National Wildlife Refuge effective October 26, 2013 at 12:01 am. The emergency closure is issued pursuant to federal regulations at 50 CFR 36.42.

Operating under the assumption of lagging indicators, the known human-caused brown bear mortalities on the Kenai Peninsula in 2013 now total at least 66 bears. This includes a minimum of 43 brown bears taken during spring and fall hunting seasons, and 23 bears killed through defense of life and property takings, illegal takings, agency kills of problem bears, and vehicle collisions. Total mortalities now represent more than 10 percent of the best available estimate of a total Kenai Peninsula brown bear population, numbering 624 bears.



Andy Loranger in announcing the Refuge emergency closure. In addition to the total number of mortalities, a high number of reproductive-age female bears have been killed. Prior to 2013, the Alaska Department of Fish and Game limited the annual number of human-caused mortalities of adult female brown bears at 10. At least 22 adult females, or 33 per cent of all known mortalities, have been killed so far this year, more than double the previously established limits.

The Service believes that this level of mortality, which includes a high rate of loss of adult female bears, will result in a substantial reduction in the Kenai Peninsula's brown bear population. This would create a conservation concern for this population, which in turn would negatively impact hunters and many other Refuge visitors who value and enjoy viewing and photographing bears." Actual human-caused mortalities are higher than the documented number. "Unreported human-caused mortalities are also occurring at an unknown rate, and must be considered when identifying sustainable harvest levels," said Morton.

While this emergency closure is only temporary under applicable regulations and will last for 30 days, the Service intends to develop and implement a longer term brown bear harvest management strategy on the Refuge.

"As it has in previous years, the Service envisions developing and eventually implementing harvest parameters after appropriate public input and review, in an effort to ensure that harvests remain sustainable, and which focus on adequately protecting adult female bears for the healthy reproduction of the brown bear population on the Kenai Peninsula," Morton said.

The Service will hold public hearings in the near future at which this strategy will be presented to the public. Hearing dates will be released at a later date.

"We do not take this closure lightly and will work with the Alaska Department of Fish & Game to develop a strategy to collaboratively manage brown bear populations that is consistent with the mandates of both agencies," said Loranger.

For additional information, please contact the Kenai National Wildlife Refuge office during regular business hours at (907)

## State Disappointed with U.S. Fish and Wildlife Service Decision to Close Brown Bear Hunting on the Kenai Peninsula

The State of Alaska released a statement on are consistent with the state constitution's re-October 25, 2013 stating its disappointed with quirement for sustainable populations." Vincent the U.S. Fish and Wildlife Services decision to -Lang added, "The current harvest of bears this use emergency authority to close national wild- year is not unexpected and does not represent life refuge lands on the Kenal Peninsula to the a viability concern. Once again we are faced taking of brown bears.

"This action is an unnecessary and unjustified the management of Alaska's wildlife." preemption of state hunting regulations," said Because viability of bears is not a concern, non-Doug Vincent-Lang, Director of the Division of refuge lands on the Kenai Peninsula normally Wildlife Conservation. "The state regulations open to hunting will remain open to brown bear were developed by the Alaska Board of Game harvest. in an open public process and addressed in- For more information or the reach Mr. Vincentcreasing numbers of bears, public concerns Lang in Anchorage, call: 907-267-2339.◆ over increased human-bear interactions, and

with overreach by the federal government into

#### State of Alaska Does Good, Sustainable Work in Managing Kenai Brown Bears

In an Oct. 30 Compass piece, former sary to ensure conservation. Simply put, governor Tony Knowles and Dr. John our professional biologists agree that Schoen inaccurately insinuate that the there is no long-term conservation con-Alaska Board of Game and the Alaska cern with the number of bears killed this Department of Fish and Game are mis- year. managing brown bears on the Kenai Pen- The Department is constitutionally insula and putting their long-term conser- bound to actively manage our wildlife to vation at risk. This is simply not true.

of whom stated that this is causing in- tions healthy. creased human-bear interactions and In contrast, national Refuge and Park

bear harvest opportunities for a year or two to stabilize bear numbers and allow legal harvest of the bears most likely to be causing problems. Using an economic analogy, this could be viewed as a "market correction" in bear numbers. The Department reviewed the Board's proposed approach at the meeting, and concurred that this short-

term strategy would have no adverse philosophy put into practice, the Fish and concerns, the Department would have Unimak Island, eliminating an important the authority to restrict hunting at any mandates don't allow for populations to time if our biologists believe it is neces-

provide for the maximum benefit to Alas-At its meeting in Kenai last spring, the kans while maintaining sustainability. We Alaska Board of Game heard from the practice active ecosystem management, Department that brown bear numbers on which recognizes that humans are a sigthe Kenai Peninsula have increased sub- nificant part of the ecosystem, with the stantially over the past decade and are ultimate goal of providing economic opcontinuing to increase. They also heard portunity, recreational benefits and food testimony from many people, a majority security while keeping wildlife popula-

safety concerns. Indeed, there have been lands within Alaska are managed using a some serious bear encounters on the passive management approach. Under Peninsula and the number of bears killed the Federal system, "natural diversity" is in defense of life and property is signifi- paramount and wildlife numbers are alcant. In response, the Board of Game lowed to fluctuate widely. To give you a chose to temporarily increase brown real life example of this management



impact on long-term viability of the Wildlife Service considers it acceptable brown bear population. If there were for an entire caribou herd to die out on stepped in to prevent over-harvest. Also, food source for subsistence users. The the Department of Fish and Game retains Alaska Department of Fish and Game's (continue on page 6)

# USFS Cabin Closures...(continued from page 3.)

(continued from page. 3)

the Juneau Empire at www.juneauempire.com. Footnote citation provided)

To volunteer or not to volunteer; Putz said they would "love" to have volunteers working on their cabins, but many cabin locations are remote and expensive to get to. There are other obstacles, as well. Volunteers are essentially considered employees, and are required to have the same training as employees. "We have a lot of rules and regulations on safety... just making sure people have all the training they need to go out in the woods with brown bears, to be on top of ladders, to use power tools," Putz said. "It's not easy to get through the red tape that protects us."

Forest Service Supervisor Forrest Cole said training isn't a "rigorous process." Aviation safety training, for example, is required for everyone on a Forest Service flight, from the Chief of the Forest Service, to a volunteer, to, recently, Sen. Lisa Murkowski, he said. He said that particular training takes between 30 minutes and an hour. A larger issue for at least one volunteer group is that, several years ago, the Forest Service disallowed the use of chainsaws in designated wilderness areas. "They fired us," said Tom Donek, who was in charge of the group's Admiralty Island cabin maintenance. We used to go out and maintain the cabins. They decided a few years ago that they no longer wanted us to cut firewood, and they took our chainsaws away. They told us if we wanted to continue... we'd have to use misery whips [a two-man crosscut saw.] Quite frankly, I couldn't get any volunteers, so we basically had to quit." Donek said the Territorial Sportsmen maintained every cabin on Admiralty Island at one time or another.

In the earlier days, the group provided "everything" — transportation, food, supplies, and labor.

Later, the Forest Service would sometimes provide one aspect of the project — transportation, for example — and the Territorial Sportsmen would provide everything else, depending on the project.

"Gambier Cabin, in Gambier Bay... some of the last times we did it we'd take our own boats down there and work off our boats," Donek said. "We provided basically everything." The group did complete some training, but Donek said the Forest Service "avoided" others. "Having a 20-year-old kid tell somebody who's been running a chainsaw for the last 30 years how to run a chainsaw just didn't seem like something they wanted to take on," he said.

The Territorial Sportsmen are now working with the state, something member Jack Manning is in charge of. "We put our energy where it was welcome," he said. Cole said when he became supervisor about 10 years ago; there was a variety of regulations and allowances regarding chainsaws. Sometimes they could be used for firewood, sometimes not; sometimes volunteers could use them, sometimes not. "We had the same folks volunteering or doing work on one district they couldn't do on another," he said.

When assessing disparities, they realized the Alaska National Interest Lands Conservation Act (passed in 1980) and the Wilderness Act (passed in 1964) say chainsaws need authorization, he said.

So they disallowed it for firewood, in part because cabins with wood-stoves were developing widening clear-cut areas around them. They also converted several cabins from wood stoves to oil.

"For the sake of consistency, and resource damage around the cabins, we basically curtailed it [in wilderness areas]," he said. The Forest Service now allows some motor usage and disallows others on a case-bycase, site-specific basis. Cole said he expects volunteers will take a bigger and bigger role as the Forest

Service's budget shrinks. According to Forest Service calculations, from Oct. 1, 2012 to Sept. 30, 2013, 365 volunteers and interns worked 36,277 hours valued at \$803,171.

Manning said the Territorial Sportsmen aren't against working with the Forest Service. He added, however, that disallowing power tools "is how you kill a cabin. Nobody can work on it; there's no wood; people stop using it."

Recreation Program Manager for the Juneau Ranger District Ed Grossman sald even the least popular cabins in the area are used frequently enough that he anticipates they'll stay above the threshold for closure and removal. Many Juneau cabins got more use last year, which Grossman attributes to cabin and trail upgrades, "getting the word out," and rising fuel prices. "The cost of getting to more remote cabins has gone up, so more and more people are enjoying our walk-in cabins," he said. Several Juneau cabins set use records last year. Dan Moller set what Grossman believes is a Tongass-wide record at 280 booked nights. Eagle Glacier exceeded 200 for the first time, John Muir was rented 250 nights, and Peterson Lake set a new record at 198 nights. The district's lowest use cabin, East Turner Lake, saw 26 rented nights. West Turner Lake, which is maintained on the same trip, saw 73 nights.

Despite high use, Grossman said the district may need to reconsider some of the amenities it provides. At five high-use cabins — Dan Moller, John Muir, Peterson Lake, Windfall Lake and Eagle Glacier — the Forest Service provides propane and, every two to three years, flies out human waste.

"I'm not sure how we could handle (waste) any differently because of the volumes involved, but it is a very expensive service offered," he said. "In cabins near lakes or in the alpine, you can't have 1,000 people doing their thing every year and not expect a long term impact."

The Juneau Ranger District isn't a designated wilderness area, so there's no ban on power tools, but training requirements for much of the work can be an impediment to finding volunteers, said Grossman. Some of the work that requires less training is more "unpalatable," like pumping outhouses.

Given a still-declining budget, Grossman said the only options left are to raise fees or remove amenities like propane heat. "I don't know what the future bears for that," he said. "People would be pretty disap-

pointed not having a heat source in a cabin, but it could be we have to go to where you have to take a sweater. I don't know how we're going to deal with it, but somehow we're going to have to deal with it."

Emergency use is one concern some people mention: they've heard stories of people using a cabin during an emergency. "We understand some of the time people use these cabins because they're in a fix, and they need somewhere to stay that's going to keep them safe, warm, and dry," Putz said. She's been in that situation herself: she and her husband once ended up using a cabin "when we didn't intend to take a dip in the water, and the water intended for us to take a dip in it," she said.

Friends of Admiralty Island President K.J. Metcalf, who spoke on a personal level since the organization hadn't yet received detailed information, said he can't think of a specific instance where someone has used a cabin during a "desperate" situation, but said he knows it has happened, particularly on ocean-front cabins. "There's the recreational aspect and also the fact that it could be a matter of life or death if somebody were in real need of shelter," he said.

The Territorial Sportsmen's 2006 letter also referenced cabins' importance "in uncounted emergency situations." The Territorial Sportsmen also took issue with the Forest Service's switch from wood stoves to oil stoves, as people can gather wood, but not oil, in an emergency, Manning said.

Putz said the upcoming environmental assessment will provide more information about estimated costs of removal versus maintenance, among other things. She said people can help make sure the Forest Service's other 140 cabins remain by helping with upkeep and spreading the word about them. They can also help by conserving firewood at remote locations, bringing their own firewood, packing out trash and paying for reservations.

"We don't have estimates... we just know colloquially that it happens," she said of cabin "poaching." "We use the cabins too, with our families, for recreation, hunting, fishing, safety... and we are sad, too, that we are in this dilemma."

(Martin, Mary Catharine. "Forest Service Considers Closure of 12 Public Use Cabin; Some volunteers frustrated by Regulations." Juneau Empire [Juneau, AK] 8 11 2013, n. pag. Web. 8 Nov. 2013. <a href="http://iuneauempire.com/local/2013-11-08/forest-service-considers-closure-12-public-use-cabins">http://iuneauempire.com/local/2013-11-08/forest-service-considers-closure-12-public-use-cabins</a>.)



Page. 5

## State Does Good - Continued from page 4

disappear in the name of "natural diversity."

Returning to the Kenai brown bear, under this passive management philosophy, no human influence can be allowed on wildlife that would alter their natural variation. Thus, the State's strategy to address humanwildlife conflicts and provide harvest opportunity while reducing or stabilizing bear numbers is unacceptable to the Fish and Wildlife Service. Interestingly, despite their stated conservation concerns, federally managed brown bear hunts remain open on the refuge. Only state-managed hunting opportunities have been foreclosed.

Alaskans should be concerned with a movement toward passive management. Alaskans depend on the state to actively manage its wildlife and habitats for harvest opportunities to feed their families and for economic opportunity. Providing for these uses requires active, engaged management that recognizes humans as a part of the ecosystem. This is especially critical in our rural areas where wildlife provides for subsistence, and where we have been strongly encouraged by residents to actively manage Alaska's wildlife. It is why the Department conducts programs such as habitat enhancement, predation control and harvest management. Interestingly, these tools are all allowed for use under existing federal policies and are commonly used on federally managed lands in the Lower-48 but go largely unused in Alaska.

Understanding that the current Kenai brown bear hunting regulations are intended as a temporary "market adjustment," the Department and board are developing a long-term harvest strategy for brown bears. This strategy will ensure the long-term conservation of brown bears in a manner that addresses human and ecosystem considerations on the Kenai Peninsula as well as meeting the needs of its residents.

Written by Ted Spraker, Chair of the Alaska Board of Game; and Doug Vincent-Lang is director of the Division of Wildlife Conservation for the Alaska Department of Fish and Game as published in the Compass -Anchorage Daily News on November 1, 2013. The can be online at: http:// found www.adn.com/2013/11/01/3153773/compass-statedoes-good-sustainable.html.



# Hawadax Island recovery exceeding expectations: The Rat Island makeover more than just a name change

"When I first landed on what was Rat Island in 2007, it was an eerily silent place. A typical Aleutian island is teeming with wildlife, swirling with noisy, pungent birds. Not this place. It was crisscrossed with rat trails, littered with rat scat, scavenged bird bones, it even smelled ... wrong," reports Stacey Buckelew, an Island Conservation biologist. Buckelew first visited the island to help document centuries of damage to native birds and plant species from introduced invasive Norway rats (Rattus norvegicus).

Flash forward to today—five years after the successful removal of invasive Norway rats by the U.S. Fish and Wildlife Service (The Service). The Nature Conservancy (The Conservancy) and Island Conservation (IC). Much has changed. The island is hardly recognizable among the cacophony of birds calling everywhere; it's alive with bird fledglingsteals, eiders, wrens, sparrows, eagles, peregrine falcons, gulls, sandpipers. The island is transforming," says Buckelew, who has just returned from the now renamed Hawadax Island where she is helping document early stages of an extraordinary recovery.

For the first time ever, breeding tufted puffins (Fratercule cirrhate) have been documented on the island in the Alaska Maritime National Wildlife Refuge. Species thought to have been extirpated because of the rats, such as Leach's storm-petrels (Oceanodroma leucorhoe) and fork-tailed storm-petrels (Oceanodroma furcate), have been recorded on-



island. Ground-nesting and shorebird numbers are increasing as well. A 2008 survey documented 9 glaucous-winged gull (Larus glaucescens) nests. This summer, an identical survey discovered 28 nests, a three-fold increase. Black cystercatchers (Haematopus bachmani) and rock sandpiper (Calidris ptilocnemis) nests have also increased significantly.

Song sparrows (Melospiza melodia) thought to be near extirpated by rats and snow buntings (Plectrophenax nivelis) also decimated by rats are rebounding as well. \*During monitoring surveys in 2007 and 2008, we didn't record a single song sparrow. This summer, hardly 3 minutes would

pass without hearing a sparrow," said Buckelew. "The return of bird life to Hawadax Island is an inspiring example of what we can accomplish when we work together to fix a longstanding problem. It's a win for people, and it's a win for nature, said Randy Hagenstein, Alaska state director for The Nature Conservancy.

Norway rats were spilled onto the island's rocky shores in a 1780's shipwreck. Since then the rats had decimated native bird species by eating eggs, chicks, and adult birds and by ravaging habitat. In early October, 2008, after many years of intensive planning the project partners successfully removed the rats using redenticide bait. For several years leading up to implementation, project partners collected pre-removal baseline data on the island's bird, plant and intertidal species. Since the removal of rats, partners have been back several times to monitor these same species. These early increases in native bird populations are expected to lead to more ecosystem recovery. Seabirds drive the vegetation communities on rat-free islands by delivering marine based nutrients to the soil. As seabirds increase on Hawadax, scientists expect plant communities to return to this natural state.

"What a joy it was to visit Hawadax Island this summer," said Alaska Maritime National Wildlife Manager Steve Delehanty. There were birds everywhere. There is no more valuable action we can take on a National Wildlife Refuge than making it once again a haven for wildtife."

To read more, visit: http://seebirdrestoration.org/. For more information, contact: Heath Packard, Island Conservation, 360-584-3051; Dustin Solberg. The Nature Conservancy in Alaska, 907-424-5101; Steve Delehanty and Poppy Benson, U.S. Fish and Wildlife Service, 907-235-6546. ◆

#### Science Center Back in Business

There was an odd silence at the BLM Campbell Creek Science port provide critical additional funds to pay for Intermittent shutdown, 19 school programs and 6 meetings were canceled, nues of nearly \$12,500 from program fees and rentals. affecting nearly 1,200 students, teachers, parents, and community members. Those affected included:

- ones who had been scheduled to come for field trips, working, talented staff took a real hit to their income." after-school programs, and weekend family days on other outdoor topics:
- 350 community members planning to use the Science Center rooms for trail and club meetings, leadership development training, nonprofit meetings, government training, chickadee research, and a public lecture series;

The government shutdown was a reminder to us of how many people value the Campbell Creek Science Center and how many citizens benefit from the amazing education programs offered by the BLM," says Amanda Smith, president of the Friends of the Campbell Creek Science Center. "Hundreds of students were not able to explore hands-on science education during some of the most beautiful weeks of the year."

The Bureau of Land Management provides the salaries of three full-time employees as well as maintenance of the Science Center facility. Visitor fees and Friends group sup-

Center during the government shutdown between Oct. 1 and instructors for the 900 annual programs serving nearly Oct. 16. There were no sounds of children. As a result of the 37,000 annual visitors. The shutdown resulted in lost reve-

"Unlike full-time federal employees, our 9 intermittent science instructors did not receive any back pay," said Jeff 850 school children, teachers, and parent chaper- Brune, manager of the Science Center. "These hard-

Efforts are being made to reschedule as many of the energy, ecosystems, Alaska animals and plants, and school programs as possible in the already packed calendar of field trips and events. "It is so wonderful to hear the laughter of children again," says Brune. "We're thrilled to be back in business - helping to connect kids and adults to the natural world around us!"

For more information or to contact Mr. Brune, call: 907-267 -1241; or email: ibrune@blm.gov. 🍁

#### GREAT INFORMATIONAL SITE FOR BLM PLANNING!

Visit: http://www.blen for a complete BLM Planning and NEPA Schedule, Area Boundaries and an Overview of the BLM Planning Process.

There are LINKS to ongoing planning efforts and Planning Documents



# aska Lan Undate

Citizens' Advisory Commission on Federal Areas, Department of Natural Resources, State of Alaska 3700 Airport Way Fairbanks, AK 99709

#### **Notice to Terminate EIS** on Gates of the Arctic National Park and Preserve General Management Plan Amendment

The National Park Service (NPS) is terminating nent, began preliminary field studies in preparation Statement (EIS) on a General Management Plan application is received, the Secretary of the Interior Amendment (GMPA) for Gates of the Arctic Na- and Secretary of Transportation will jointly agree tional Park and Preserve. The NPS published a on the route for issuance of a right-of-way, after notice of intent to prepare an EIS on a GMPA/ completion of an environmental and economic Wilderness Study EIS for Gates of the Arctic Na- analysis prepared in lieu of an EIS which would tional Park and Preserve in the Federal Register otherwise be required under the National Environ-75 FR 4413, on January 27, 2010. Public scoping mental Policy Act. occurred in the spring of 2010, a preliminary alternatives newsletter was distributed to the public in and Export Authority to study the feasibility of a the fall of 2010, and a Wilderness Study newsletter road has accelerated the schedule for potentially was sent to the public in the winter of 2011. One of filling a right-of-way application. Due to the possibilthe key areas of focus for the EIS was a Wilder- ity that a right-of-way application may be filed, the ness Study for lands in the preserve that are pres- NPS decided to defer the Wilderness Study and ently identified as eligible but that have not been proposed for wilderness designation.

Under the enabling legislation, Section 201(4)(b) -(e) of the Alaska National Interest Lands Conservation Act (ANILCA), Congress provided for a right -of-way across the Kobuk Unit of the preserve for

Mountainous Gates of the Arctic in Summer (USFWS 8/1/1980)

the Wilderness Study and Environmental Impact for the application for a right-of-way. If a complete

Funding by the Alaska Industrial Development complete the GMPA with an environmental assessment. The GMPA will include a wilderness stewardship plan and update the GMP to reflect current planning standards, including zoning, capacity, and desired conditions for management. The alternatives under consideration in the GMPA do not inaccess to an adjacent mining district. In 2011, the clude any new facilities or substantial staffing State of Alaska, at the request of a project propo- changes, and are not expected to have significant

impacts on the human environment. For more information please contact Greg Dudgeon, Superintendent, Gates of the Arctic National Park and Preserve, 4175 Gelst Road, Fairbanks, AK 99709-3420; telephone (907) 457-5752.

# IN THIS ISSUE:

Notice to 1	Terminate the EIS on
Gates of the Arctic Nations	I Park and Preserve
General Managemen	of Dian Amandmans

#### Reminders -

Tongass Sustainable Cabin Management Project EA -

**BLM announces New Glennallen Field Manger** 

USFWS Proposes Information Collection Special Use Permit Applications and Reports -

Wildlife Refuge Plans to Address Cattle Damage to Islands -

Iditarod National Historic Trail featured in New Movie -

Proposed Information Collection; Visibility Valuation Survey -

> Kachemak Bay Water Trail \*Adventure Beyond the End of the Road" -

Wolf Viewing Declining in Denali National Park -

The Citizens' Advisory Commission on Federal Areas, (CACFA) will have it's next regular business meeting Juneau on Friday, January 24 and Saturday, January 25.

....just like previous meeting, the proceedings will be streamed LIVE, in real time, on Alaska Legislative Television: www.akl.tv. Thank you very much to the State of Alaska Staff that make this available and to <u>'360North'</u> and <u>'GavelALASKA'</u> who manage the archive for CACFA

at http://www.350north.orp/sevel-archives/fcategory\_search=Citizens+Advisory+Commission+on+Federal+Areas Thank you!

# Deadlines and Reminders

- BLM-Bering Sea Western Interior Resource Management Plan has opened public scoping though January 17, 2014. More information and to submit comments visit the project website at: http://www.blm.gov/ak/st/en/prog/planning/bering\_sea\_western.html;
- Central Yukon Planning Area Scoping Comment Period through January 17, 2014. For information at: www.blm.gov/ak or email the project Manager at i05cole@blm.gov;
- The Chugach National Forest Plan Revision Phase I Assessment is well underway. For more information visit the planning website at: http://www.fs.usda.gov/detail/chugach/landmanagement/ planning/?cid=stelordb5408185.
- ANILCA TRAININGS conducted by the Institute of the North-a twice annual training "...at the request of Congress, the Institute of the North created a detailed and in-depth training curriculum on the Alaska National Interest Lands Conservation Act (ANH.CA) of 1980. The curriculum illuminates the Alaska context for this sweeping and historic lands act and explains, in detail, its unique aspects." This is a two-day course, in Anchorage, on March 5-6, 2014. For more information, visit the Institute of the North online at: https://www.institutenorth.org/programs/alaska-commons/anilcatraining/;
- 2014 ALASKA STATEWIDE TRAILS CONFERENCE will be held at the Alaska Pacific University in Anchorage from April 24th to 26th, 2014. For more information contact Steve Cleary at steve.cleary@alaska-trails.org; or visit online at: http://www.alaska-trails.org/;
- Tongass NF Sustainable Cabin Management EA; For all Project documents and comment deadlines, visit online at: http://go.usa.gov/WOEk (case sensitive);
- The next Citizens' Advisory Commission on Federal Areas meeting will be held in Juneau on Friday, January 24 and Saturday, January 25, 2014. Location, agenda and more meeting information will be available as the meeting date approaches.

# Agency Websites:

## National Park Service

http://www.nps.gov/state/ak/index.htm

U.S. Fish & Wildlife Service http://alaska.fws.gov/

U.S. Forest Service - Region 10, AK http://www.fs.usda.gov/r10/

**Bureau of Land Management** http://www.blm.gov/ak/st/en.html

Department of the Interior http://www.doi.gov/

National Marine Fisheries Service http://www.nmfs.noaa.gov/

## Tongass Sustainable Cabin Management Project **Environment Assessment**

The Tongass National Forest Sustainable during either 30-day comment period will Assessment is available online at http:// decisional review and objection process. go.usa.gov/WOEk (case sensitive), to find the website to "Project Documents - Analysis". the cabins, summarizes public involvement and public input, and fully explains the Proposed Action, the no-action and a third alter- clicking the "Subscribe to Email Updates" native. The health and safety analysis conducted for this project is attached as Appendix C.

Many people, groups and agencies commented on this project during the first 30-day comment period which began October 13, 2012. To give the public additional opportunity to learn more about the cabins and comment on the alternatives, there will be a second 30-day comment period after this EA is released. Once a legal ad is published in the Ketchikan Daily News in early December, 2013, an additional 30-day comment period will begin.

The Forest is seeking your input on how to manage the 12 cabins addressed in the EA. It would be most helpful if your comments are site-specific, detailed, and specific to the Proposed Action and alternatives in the EA. Please provide the reason(s) you are concerned or have suggestions. Individuals who have submitted specific, written comments

Cabin Management Project Environmental have standing to participate in the pre-

For more information, please contact Victoassociated maps and appendices, navigate the ria Houser, Recreation Planner, at (907) 826-1614 or by email at: vhouser@fs.fed.us. If This EA explains the current conditions of you would like to receive further information about this project via email, please sign up at: http://go.usa.gov/WOEk (case sensitive) by

#### **BLM Names New** Glennallen Field Manager

On November 18, the BLM announces the selection of Dennis Teitzel as Glennallen Field Manager. Teitzel comes to BLM-Alaska from the BLM's Montana State Office; he joined the BLM at the Butte, Montana Field

Office following a thirty year military career.

Mr. Teitzel received a great deal of his natural resource management experience working as the Range Management Officer for 6 years on the Twentynine Palms Marine Corp Air Ground Combat Center in the Mojave

Desert; and he is looking forward to living the rural Alaska lifestyle.

For more information about Mr. Teitzel and the other BLM Field Managers visit: http://www.blm.gov/ak/st/en/ fo/ado/ meet\_our\_managers.html. •



#### **Iditarod National Historic Trail featured** in New Movie

A documentary titled, "ICEBOUND" has recently been release. The 100 minute movie is about the true story of the 1925 "Serum Run," in which 34 men and their dog sled teams rushed anti-toxin across the frozen landscape to save the children of Nome, Alaska from a diphtheria outbreak. The documentary premiered at the Anchorage International Film Festival held at the Bear's Tooth Theater August 6, 2013. The documentary will be shown again at the Anchorage Museum at Rasmuson Center 2p, Sunday December 15.

Narrated by Sir Patrick Stewart, the documentary brings to light compelling new information and insights into the life-saving "mush across Alaska," which followed the old Iditarod Trail on a section now designated as part of the Iditarod National Historic Trail. BLM's Iditarod National Historic Trail Program provided technical support for the production, and the Iditarod Historic Trail Alliance provided both technical and financial support. For more information on the movie, visit https://www.facebook.com/pages/ Icebound/139729382798919; or call KJ Mushovic at: 907-271-3322 or email at: kimushovic@blm.com. ◆

## **Commission Members**

Representative Wes Keller, Wasilla Chairman - (H)

Mark Fish, Anchorage

Vice Chairman - (G)

Rod Arno, Palmer (S)

**Executive Committee** 

Charlie Lean, Nome (G)

**Executive Committee** 

Senator John Coghill, Fairbanks (G)

Teresa Hanson, Fairbanks (G)

Kathleen Liska, Anchorage (G)

Mike Meekin, Palmer (H)

Warren Olson, Anchorage (S)

Ron Somerville, Juneau (H)

Susan Smith, Chokosna (G)

Frank Woods, Dillingham (G)

(S) SENATE APPOINTMENT

(H) HOUSE APPOINTMENT

(G) GOVERNOR'S APPOINTMENT

## **Commission Staff**

Stan Leaphart

**Executive Director** 

907-374-3737

stan.leaphart@alaska.gov

Karrie Improte

Commission Assistant

907-451-2035

karrie.improte@alaska.gov

For more information, visit our website:

## www.dnr.alaska.gov/commis/cacfa

AS 41.37.160 The Citizens' Advisory Commission on Federal Management Areas in Alaska is established in the department [Natural Resources]. In the exercise of its responsibili-ties, the commission shall consider the views of citizens of the state and officials of the state.

Bull on Wosnesenski Island: Photo Credit - USFWS / Steve Ebert



#### **Proposed Information Collection** National Wildlife Refuge Special Use Permit Applications and Reports

The Refuge Recreation Act of 1962 allows the use of refuges for public recreation when it is not inconsistent or does not interfere with the primary purpose(s) of the refuge The Alaska National Interest Lands Conservation Act (ANILCA) provides specific authorization and guidance for the administration and management of national wildlife for the issuance of permits under certain circumstances. We issue special use permits for a specific period as determined by the type a The U.S. Fish and Wildlife Service will ask search, etc. that might have a large impact on refuge rethe Office of Management and Budget (OMB) to approve the information collection (IC) described below. As required by the Paperwork Reduction Act of 1995 and as part of our continuing efforts to reduce paperwork and respond- different management needs and resources at each refuge, ent burden, we invite the general public and other Federal agencies to take this opportunity to comment on this IC This IC is scheduled to expire on June 30, 2014. We may not conduct or sponsor and a person is not required to respond to a collection of information unless it displays a or different information. currently valid OMB control number. Comments on this IC, must be receive by January 13, 2014.

Information Collection Clearance Officer, U.S. Fish and aware of: (1) The requirements of the permit, and (2) his/ Wildlife Service, MS 2042-PDM, 4401 North Fairfax brive, Arlington, VA 22203, or by email to hope required for the permit. We identify conditions as an addengate or please include "1018-0102" in the subject dum to the permit. Most of the special conditions pertain to line of your comments. For more information on this pro- how a permitted activity may be conducted and do not ject contact. Hope Grey at hope grey@fire.gov or 703-358 require the collection of information. However, some spe--2482

Act of 1966, as amended by the National Wildlife Refuge mation collection. System Improvement Act of 1997, consolidated all refuge units into a single National Wildlife Refuge System to (System) It also authorized the System to offer visitor and public programs, including those facilitated by commercial visitor and management support services, on lands of the System when we find that the activities are appropriate and compatible with the purpose for which the refuge was established and the System's mission and location of the management activity or visitor service provided

These permits authorize activities such as:

-Agricultural activities:

-Beneficial management tools that can be used to provide the best habitat possible on some refuges

Special events, group visits and other one-time events,

-Recreational visitor service operations.

-Guiding for fishing, hunting, wildlife education, and interpretation:

-Commercial filming and other commercial activities;

-Building and using cabins to support subsistence or commercial activities (in Alaska) (50 CFR 26.35 and 36.41);

-Research, inventory and monitoring, and other noncommercial activities.

The forms serve as both the application and permit and refuges within the State of Alaska. Its provisions provide the currently approved forms may be viewed at http:// HENRY firs gov/forms/

For activities such as, commercial visitor services, resources, the System may require applicants to provide more detail on operations, techniques, and locations. Because of the span of activities covered by special use permits and the respondents may not be required to answer all questions. Depending on the requested activity, refuge managers have the discretion to ask for less information than appears on the forms. However, refuge managers cannot ask for more

The System issues permits for a specific period as determined by the type and location of the use or service provid-Send your comments on the IC to by mail to The Service ed, and use these permits to ensure that the applicant is cial conditions, such as activity reports, before and after site The National Wildlife Refuge System Administration photographs, or data sharing, would qualify as an infor-

Comments concerning this information collection specific

-Whether or not the collection of information is necessary, including whether or not the information will have practical utility;

-The accuracy of the estimate of the burden for this collection of information;

-Ways to enhance the quality, utility, and clarity of the information to be collected; and

-Ways to minimize the burden of the collection of information on respondents.

Comments submitted in response to this notice will become a matter of public record; and a summary of each comment will be included in the request made to OMB for approval of this IC. You should be aware that your entire comment, including your personal identifying information, may be made publicly available at any time.

# Wildlife Refuge Plans to Address Cattle Damage to Islands

Alaska Maritime National Wildlife Refuge Alaska, and both islands have deteriorated alternatives, analysis of impacts, and the there are cattle carcasses scattered around, preferred alternative.

manager, Steve Delehanty, has announced wildlife habitat caused by cattle left behind the start of a public scoping process to when ranchers left the islands years ago. identify issues and alternatives to address Chirikof Island was first stocked with cattle damage from unauthorized cattle on Wos- in the late 1880s when the island was leased nesenski and Chirikof Islands. Scoping will by a large fox ranching enterprise. Cattle include meetings with interested federal, were introduced on Wosnesenski Island in state, and local agencies, Federally recog- 1938 for personal use by a resident family. nized Tribes, stakeholders and the general Without management or predators, the public. After the close of scoping, in ac- cattle have multiplied. Today, there are cordance with the National Environmental roughly 800 cattle on Chirikof Island and Policy Act (NEPA), an Environmental As- 200 on Wosnesenski Island. "I have been to sessment or Environmental Impact State- both islands" said Delehanty. "It's a sad ment will be prepared for each island. sight. The vegetation is short, some areas These documents will lay out the issues, have been turned into bare sand dunes, and cattle are trampling wildlife habitat, Wosnesenski and Chirikof are remote, archaeological sites, and sensitive wetuninhabited islands located in southwest lands." Island salmon streams, (continues. p.5)


# Kachemak Bay Water Trail "Adventure Beyond the End of the Road"

The Kachemak Bay Water Trail is a 125-mile route that extends from the Homer Spit to the City of Seldovia; it provides a wealth of conservation and outdoor recreational opportunities.

The Kachemak Bay Water Trail Steering Committee is working to design, develop, and maintain a water trail with the focus on the exploration, understanding, and stewardship of the natural treasure that is Kachemak Bay. The water trail encompasses communities throughout Kachemak Bay. Many organizations are helping create this trail, including: the National Park Service - Rivers, Trails and Conservation Assistance Program, Alaska State Parks, Kenai Peninsula Borough, Cities and Chambers of Commerce of Homer and Seldovia, Cook Inlet Keeper, Kachemak Bay Conservation Society, NOAA Kasitsna Bay Lab, Kachemak Bay Research Reserve, Kachemak Bay Wooden Boat Society, HoWL, Friends of Kachemak Bay State Park, Alaska Department of Fish and Game, Kachemak Heritage Land Trust, Homer Soil and Water Conservation District, and Alaska Trails.

Through this vast partnership effort, the Kachemak Bay Water Trail will provide an opportunity for visitors to experience the diverse habitat, spectacular wildlife, and scenic beauty that Alaska has to offer. The Kachemak Bay Water Trail was also recognized by the American Society of Landscape Architects as one of several 'Year of Public Service' projects! See the Map at the left for an overview.

For more information visit: <a href="http://www.kechamakbannaterhall.cog">http://www.kechamakbannaterhall.cog</a>
Trail of the Month, as printed in Conservation + Recreation Newsletter by the NPS, is a free monthly publication to share activities and successes of National Park Service Conservation and Outdoor Recreation programs and partners. Use this link to Subscribe or contact the National Park Service - Conservation and Recreation Programs; 1201 Eye Street, N.W.; Washington DC, 20005. <a href="https://www.echamakbannaterhall.cog">https://www.echamakbannaterhall.cog</a>





# Proposed Information Collection; Visibility Valuation Survey

The National Park Service will ask the Office of Management and Budget (OMB) to approve the information collection (IC) described below. As required by the Paperwork Reduction Act of 1995 and as part of the continuing efforts to reduce paperwork and respondent burden, the NPS invites the general public and other Federal agencies to take this opportunity to comment on this IC. The National Park Service may not conduct or sponsor, and a person is not required to respond to, a collection of information unless it displays a currently valid OMB control number.

The Clean Air Act charges the NPS with an "affirmative responsibility to protect air quality related values (including visibility)." The NPS believes that the value of visibility changes should be represented in cost-benefit analyses performed regarding state and federal efforts that may affect visibility (including the Regional Haze Rule, 40 CFR Part 51). Updated estimates of visibility benefits are required because the studies conducted in the 1970s and 1980s do not reflect current baseline visibility conditions in national parks and wilderness areas.

The NPS plans to conduct a nationwide stated preference survey to estimate the value of visibility changes in national parks and wilderness areas. Survey development and pre-testing have already been conducted under a previous IC (OMB Control Number 1024–0255). The purpose of this IC is to conduct the full, national survey.

The NPS invites comments concerning this information collection on:

Whether or not the collection of infor-

mation is necessary, including whether or not the information will have practical utility;

- The accuracy of our estimate of the burden for this collection of information;
- Ways to enhance the quality, utility, and clarity of the information to be collected; and
- Ways to minimize the burden of the collection of information on respondents.

Comments submitted in response to this notice become a matter of public record and will be included or summarize in the request to OMB to approve this IC. Before including your address, phone number, email address, or other personal identifying information in your comment, you should be aware that your entire comment, including your personal identifying information, may be made publicly available at any time. While you can ask us in your comment to withhold your personal identifying information from public review, the NPS cannot guarantee that it will be able to do so.

Please direct all written comments on this IC to Phadrea Ponds, Information Collection Coordinator, National Park Service, 1201 Oakridge Drive, Fort Collins, CO 80525; or pponds@nps.gov. Please reference Information Collection 1024—COLORIV in the subject line or Bret Meldrum, Chief, Social Science Program, National Park Service, 1201 Oakridge Drive, Fort Collins, CO 80525–5596; Bret Meldrum@nps.gov; or 970–267–7295.

Comments we must received on or before January 13, 2014.◆

## ... Cattle Damage

Continued from p.3

lakes, and wetlands are particularly hard hit.

"We want to hear from people who have constructive ideas and a willingness to help us solve this problem," said Delehanty. "It's time to restore these islands and finally help them fulfill their congressionally mandated destiny as a wildlife refuge."

The deadline to submit ideas on issues and alternatives that should be be considered in the NEPA documents is January 31, 2014. Submissions will be accepted by:

E-mail: fw7\_akmaritime@fws.gov

Letter: Alaska Maritime National Wildlife Refuge; 95 Sterling Hwy, Suite 1, Homer, AK 99603

Phone: 907-235-7835, or Fax: 907-235-7783

Or at open houses:

Homer - December 16, 2013, 4 to 6 p.m., at the Islands and Ocean Visitor Center, 95 Sterling

Kodiak - January 7, 2014, 4 to 6 p.m., at the Kodiak National Wildlife Refuge Visitor Center, 402 Center St.

Opportunities to comment on the draft Environmental Assessment or Environmental Impact Statement documents will also be provided. The U.S. Fish and Wildlife Service (Alaska Region) is committed to ensuring access to this open house for all participants. If you need an accommodation (i.e. sign language interpreting, large print materials, etc.), please contact Steve Delehanty (907-226-4627 or Steve Delehanty@fws.gov) with your request by close of business December 9 (for the Homer open house) or December 31 (for the Philip Hooge, Assistant Superinten-Kodiak open house), or as soon as practicable.

All comments received, including those from individuals, become part of the public record, and are available to the public upon request in accordance with the Freedom of Information Act, NEPA, and Departmental policies and procedures. Name, address, phone number, e-mail address, or other personal identifying information, if attached to a comment, may be made available to the public upon request. Withholding personal identifying information from public review can be requested but cannot be guaranteed.

To get on the mailing list for the unauthorized cattle issue, please contact the refuge by any of the methods listed above.

More information and project updates will be posted online at: http://www.fws.gov/alaska/nwr/ akmar/grazing.htm .

## According to an NPS News Release: Wolf Viewing Declining in Denali National Park

For a third consecutive year, Na- seen by visitors often leave the park cent (2012), 21 percent (2011) and 44 additional areas where many of the percent (2010).

tracking, and have documented the east boundary. decrease in the number of wolves north of the Alaska Range.

decline in viewing opportunities is viewing data. complex. "We are just beginning to The park has a total annual visitawolf losses on viewability," said Dr. year. dent for Resources, Science, and Park, visit their website at: Learning.

legal in Denali National Preserve, pm daily.

located on the far western edges of the park. Subsistence harvests are legal in the preserve and the 1980 additions to the national park. Most of the combined hunting and trapping efforts take place in the western areas of the new park lands, but documented wolf harvest is quite small. "We generally don't see the wolves in the western portions of Denali moving to den near the park road," Hooge said. The wolves commonly

tional Park Service researchers have to follow migrating prey species found that visitors traveling in bus- such as caribou," Hooge said. "Prior es on the Denali Park Road have to 2010, one of the areas at the had significantly declining opportu- boundary of the park most frequentnities to see wolves. In a random ed by wolves was closed to hunting sample of 80 bus trips this summer, by the State of Alaska". In 2010, the wolves were seen on three occa- National Park Service asked the sions, or about 4 percent of the trips. Alaska Board of Game to expand By contrast, in the three previous the buffer zone, which would have years the percentages were 12 per- prohibited hunting and trapping in most-viewed wolves winter. The NPS biologists gather data on the board declined this request, and wolf packs that range on the north voted to also eliminate the existing side of the Alaska Range by radio buffer zone along the park's north-

The wolf viewing data is available that den and roam in closer proxim- on-line at www.nps.gov/dena/ ity to the road in the eastern half of naturescience/wolfviewing.htm. the park, as well as a decline in the Researchers will be explaining the overall number of wolves in Denali data more thoroughly in a peerreviewed paper expected to be The relationship between the de- available in the spring of 2014. The cline in wolf populations and the NPS will continue to gather wolf

learn about the factors, such as pack tion of over 400,000. Approximately disruption, that play a role in mag- 200,000 visitors travel on buses to nifying the impacts of individual Toklat (Mile 53) or beyond each

For additional information on the www.nps.gov/dena or by phone at Sport hunting and trapping are 907-683-9532 from 9:00 am to 4:00

