University of Alaska Land Grant Status

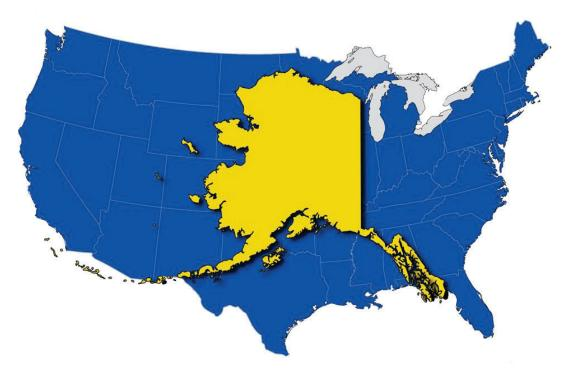
Senate Joint Resolution 8

Senate Resources Committee
March 12, 2021



University Land Grant

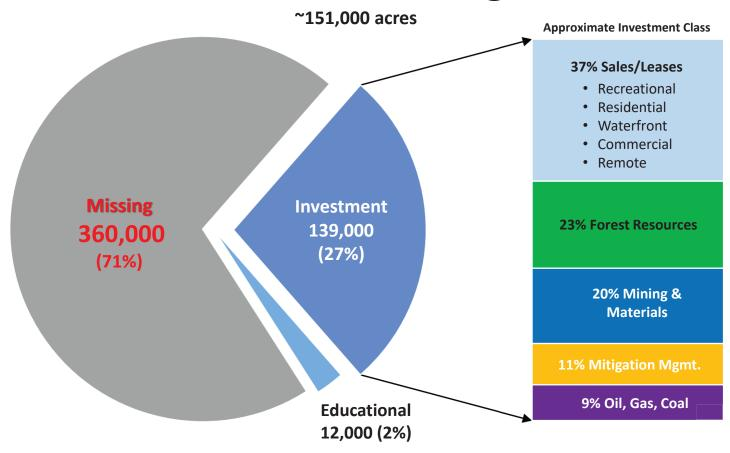
- Only Delaware & Hawaii rank <u>below</u> Alaska in higher education land grants
- UA only received ~111,000 acres of its federal land grant entitlement
- This grant makes up the bulk of UA's current 151,000 acre holdings
- Remaining land received from state & municipal sources, private gifts and bequests, and UA land acquisitions



UA's Land Grant deficit is 360,000 acres



UA Land Holdings



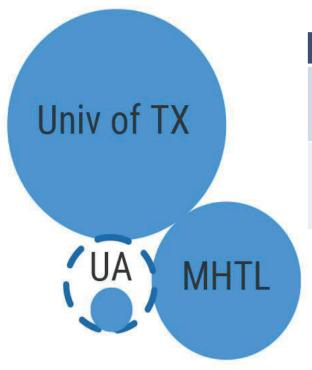
Educational: Includes campuses, research sites and other facilities

UNIVERSITY

of ALASKA

Many Traditions One Alaska

UA Land Grant Acreage Comparison



Univ. of Texas	Univ. of Alaska	Mental Health Trust
2.1 Million Acres	150,000 Acres (360,000 missing)	1 Million Acres
Generated \$21.4 billion (cumulative as of 2019)	Generated \$6.8 million (2019)	Generated \$10.6 million <i>(2019)</i>

Despite an incomplete land endowment

UA has generated more than

\$220 million from its trust land assets

since 1980s



Fulfilling UA's Land Grant

- Robust permanent land endowment would allow University to generate more revenue, and over time help moderate state general fund support
- State of Alaska repeated attempts to remedy gap, but constitutionally precluded from doing so
- Federal government's position is that University land was included in Alaska's Statehood Act grant and has resisted remedies that rely solely on additional federal lands



Framework for Solution

- Dedications are constitutionally allowed when required by federal government for state participation in federal programs
- Solution may entail a collaborative state-federal program
- Alaska Congressional Delegation, Governor, DNR and Dept. of Interior are working together to achieve a solution to fulfill UA's land grant



University of Alaska Fiscal Foundation Act

- Federal legislation by Alaska's Congressional Delegation
- Establishes program within Bureau of Land Management to identify and convey available lands to UA from lands selected by State of Alaska
- Framework for UA and State to jointly identify up to 360,000 acres
- U.S. Dept. of Interior will provide technical assistance identifying lands for inclusion in program
- Delegation working towards reintroduction in 117th
 Congress



Thank You

